# Lessard-Sams Outdoor Heritage Council Fiscal Year 2020 / ML 2019 Request for Funding

Date: May 31, 2018

Program or Project Title: RIM Grassland Reserve

Funds Requested: \$4,370,000

Manager's Name: John Voz

Title: RIM Easement and Working Lands Specialist

Organization: BWSR

Address: 26624 North Tower Road City: Detroit Lakes, MN 56501 Office Number: 218-846-8426 Email: john.voz@state.mn.us

Website: http://www.bwsr.state.mn.us/index.html

County Locations: Not Listed

#### Regions in which work will take place:

• Forest / Prairie Transition

Prairie

#### Activity types:

Protect in Easement

#### Priority resources addressed by activity:

• Prairie

## Abstract:

Using the Reinvest in Minnesota (RIM) program, this project will address the potential loss of grassland habitats from conversion to cropland and accelerate grassland protection efforts not covered by other programs. Working in coordination with established Prairie Conservation Plan Local Technical Teams (LTTs), this proposal will enroll 1000 RIM acres (approximately 13 easements), focusing on Minnesota Prairie Plan-identified landscapes.

### Design and scope of work:

In 2018 alone over 200,000 acres of CRP will expire in Minnesota. Over the next three years 347,000 additional acres will expire - in geographical terms, 15 townships or 542.47 square miles. Minnesota was once a land of 18 million acres of prairie. Today less than two percent remains. The few acres of native remnant prairie that remain were once thought of as too rocky or wet for row crops but not anymore. If the current trajectory of grassland and prairie loss continues it will be devastating to grassland wildlife populations, including pollinator species.

This proposal, working in partnership with Prairie Conservation Plan Local Technical Teams (LTTs), focuses on protecting current grasslands and buffering native prairie that are within wildlife habitat complexes not covered by other conservation programs. There are programs for native prairie such as NPB and NTGP NWR and programs for cropland, but there are no programs for 'in between' grasslands. As Soil and Water Conservation Districts (SWCDs) and LTTs review these areas for possible enrollment, they may find additional tracts that are native prairie. With this project, some native prairie may be included to square up parcels. In cases where larger tracts are identified, they will contact the DNR's Biological Survey and Native Prairie Bank staff for a more formal botanical survey of the site.

The loss of native prairie and grassland habitat is arguably the greatest conservation challenge facing northwest, western and southern Minnesota. This proposal aims to protect 1000 acres of prairie and grassland habitat by coordinating and accelerating the enrollment of Reinvest in Minnesota (RIM) through private land easements. This level of acceleration is needed to address today's rapid loss of grassland habitat and meet the goals set forth in the Minnesota Prairie Conservation Plan.



# Which sections of the Minnesota Statewide Conservation and Preservation Plan are applicable to this project:

- H1 Protect priority land habitats
- H5 Restore land, wetlands and wetland-associated watersheds

## Which other plans are addressed in this proposal:

- Minnesota Prairie Conservation Plan
- Minnesota's Wildlife Action Plan 2015-2025

# Describe how your program will advance the indicators identified in the plans selected:

Following guidance in the Minnesota Wildlife Action Plan and Minnesota Prairie Conservation Plan, Local Technical Teams will play a key role in project selection. Consistent with the Prairie Conservation Plan there will also be a focus on:

- Stable or increasing native plant diversity, condition and cover;
- Stable or decreasing cover of invasive woody vegetation; Establishment of a diverse community of native grasses and forbs with geographically appropriate local ecotypes;
- Supporting diverse populations of native birds and insects, including declining prairie obligate species such as declining butterfly species, prairie chickens, meadowlarks, sedge wrens and prairie orchids.

# Which LSOHC section priorities are addressed in this proposal:

#### Prairie:

• Protect, enhance, and restore remnant native prairie, Big Woods forests, and oak savanna

#### Forest / Prairie Transition:

• Protect, enhance, and restore rare native remnant prairie

# Describe how your program will produce and demonstrate a significant and permanent conservation legacy and/or outcomes for fish, game, and wildlife as indicated in the LSOHC priorities:

This program will focus on key parcels in need of protection and restoration using a ranking process and input from LTTs. Without permanent protection options, these grasslands are under great threat of conversion to row crops. This project will focus on LSOHC priorities by ensuring that key core parcels are protected while increasing participation of private landowners in habitat projects, and by restoring and enhancing grassland habitats.

# Describe how the proposal uses science-based targeting that leverages or expands corridors and complexes, reduces fragmentation or protects areas identified in the MN County Biological Survey:

Native prairies are often part of large complexes of restored prairies, grasslands, and wetlands. These complexes will be the top priority for this project using the MN Prairie Plan framework. A preference will be given to protecting expiring CRP with enrollment of adjacent remnant prairie as identified in the MN County Biological Survey. This focus on expiring CRP will fill a niche that cannot otherwise be filled by the Native Prairie Bank program. LTT's will help guide restoration strategies such as prescribed burning, conservation grazing and woody tree removal to be used to restore the conditions of moderate quality prairies. In addition, the LTTs will identify remnant prairie sites that are not listed on the MN County Biological Survey and update the survey accordingly. By utilizing the LTT's, parcels will be targeted for protection and resulting acres will be tracked and reportable.

Recent genetic diversity research was conducted on Greater Prairie Chickens by the MNDNR to help us understand how birds move through the landscape using a new approach called landscape genetics. It found that prairie chickens in the northern part of the sampled area, near Glacial Ridge National Wildlife Refuge, are not very connected to prairie chickens in Clay, Otter Tail, and Wilkin counties to the south. Connecting these areas with high quality habitat would allow more genetic mixing, potentially reduce stress and mortality and eliminate the need for birds to travel long distances to find suitable habitat. This "follow the chicken" approach has worked remarkably well in identifying, targeting and protecting areas that have positive impacts on a wide range of species of greatest conservation need.

# How does the proposal address habitats that have significant value for wildlife species of greatest conservation need, and/or threatened or endangered species, and list targeted species:

Minnesota grasslands provide important habitat for a wide range of species of greatest conservation need. Consistent with guidance in The Minnesota Wildlife Action Plan and Minnesota Prairie Conservation Plan, strategic site selection will be conducted as well as efforts to minimize landscape stressors and plan for plant diversity and long-term resiliency of project sites. More than 150 Species of Greatest Conservation Need use grasslands for breeding, migration, and/or foraging.

Species that will be targeted include: Greater prairie chicken, Eastern meadowlark, Western meadowlark, Grasshopper sparrow, Northern pintail, Northern black duck, Burrowing owl, Chestnut collared longspur, Bobolink, Wilson's phalarope, Sedge wren, Plains hog-nosed snake, American badger, Prairie vole, Plains pocket mouse, Eastern spotted skunk, Dakota skipper, Monarch butterfly, Power sheik skipper, Regal fritillary, Rusty patched bumble bee.

## Identify indicator species and associated quantities this habitat will typically support:

DNR staff, in consultation with a variety of experts in non-governmental organizations (NGOs) and other agencies, have compiled a select group of indicator species and associated quantities to be used by any applicant to answer the question above.

#### **Bobolink and Grasshopper Sparrow**

The breeding territory size of Bobolinks and Grasshopper Sparrows is 1.7 and 2.1 acres, respectively, in high quality habitat in Wisconsin.

If all of the habitat was occupied, 100 acres of habitat could potentially hold approximately 60 and 48 pairs of Bobolinks and Grasshopper Sparrows, respectively.

#### Monarch Butterfly

Research from the University of Minnesota has shown that it takes approximately 30 milkweed to result in one Monarch Butterfly contributing to the overwintering Mexican population. Grasslands can have between 100-250 milkweed stems per acre. An acre of restored or enhanced grassland could potentially contribute 3 to 8 Monarchs to the population.

#### Mallards

Both the Prairie Pothole Joint Venture and the Upper Mississippi River and Great Lakes Region Joint Venture (UMRG LRJV) – use the Mallard as a focal species. The biological model used in the UMRG LRJV to estimate habitat needs to support Mallard population growth uses a simple but accepted rate of 1 Mallard pair

#### **Outcomes:**

#### Programs in forest-prairie transition region:

• Protected, restored, and enhanced nesting and migratory habitat for waterfowl, upland birds, and species of greatest conservation need A summary of the total acres acquired through this appropriation will be reported. On-site inspections are performed every three years and compliance checks are performed during the other two years to ensure maintained outcomes. An increase of native grassland habitat availability within a certain region is expected to increase the carrying capacity of grassland-dependent wildlife within that region. This would have a positive impact on both game and nongame species. We expect more abundant populations of endangered, threatened, special concern and game species as these complexes are restored.

#### Programs in prairie region:

Protected, restored, and enhanced habitat for migratory and unique Minnesota species A summary of the total acres acquired through
this appropriation will be reported. On-site inspections are performed every three years and compliance checks are performed during the other
two years to ensure maintained outcomes. An increase of native grassland habitat availability within a certain region is expected to increase
the carrying capacity of grassland-dependent wildlife within that region. This would have a positive impact on both game and nongame
species. We expect more abundant populations of endangered, threatened, special concern and game species as these complexes are restored.

## How will you sustain and/or maintain this work after the Outdoor Heritage Funds are expended:

Once a RIM easement is acquired, BWSR is responsible for monitoring and enforcement into perpetuity. The BWSR partners with local SWCDs carry-out oversight, monitoring and inspection of its conservation easements. Easements are inspected for the first five consecutive years beginning in the year after the easement is recorded. Thereafter, on-site inspections are performed every three years and compliance checks are performed in the other two years. SWCDs report to BWSR on each site inspection conducted and partners' staff document findings. A non-compliance procedure is implemented when potential violations or problems are identified.

Perpetual monitoring and enforcement costs have been calculated at \$6,500 per easement. This value is based on using local SWCD staff for monitoring and landowner relations and existing enforcement authorities. The amount listed for Easement Stewardship cover

# Explain the things you will do in the future to maintain project outcomes:

Year	Source of Funds	Step 1	Step 2	Step 3
2019-Ongoing	IStewardshin Account	Inspections first 5 years; then every 3rd year	•	Enforcement action taken by MN Attorney General office
2019-Ongoing	ILando wner Responsibility	Maintain compliance with easement terms		

# What is the degree of timing/opportunistic urgency and why it is necessary to spend public money for this work as soon as possible:

Without permanent protection options, these remnant and existing grasslands are under great threat of conversion to row crops. Under the strategic direction provided by the Minnesota Prairie Plan, and recognizing that a new wave of grassland loss is upon us, the RIM program is realigning its targets and priorities. This realignment will ensure that a gap does not exist between programs, and that a private landowner interested in permanent protection of their grassland or prairie has viable options. Funding from this proposal will provide an acceleration of targeted acres enrolled.

# How does this proposal include leverage in funds or other effort to supplement any OHF appropriation:

This application uses the skills, expertise, and time of individuals from a wide range of agencies and organizations that are part of the Prairie Conservation Plan LTTs that are well established and aware of key parcels to rank. These teams will also be able to see the big picture of how this effort fits with other OHF funded projects; and how this program will fill gaps not met by other programs to help ensure that it is implemented in a way that will effectively meet planned outcomes.

## Relationship to other funds:

• Environmental and Natural Resource Trust Fund

#### Describe the relationship of the funds:

The Farm Bill Assistance Partnership (FBAP) with BWSR, DNR, PF, NRCS, MASWCD, and SWCDs as primary partners, provides funding to SWCDs to utilize technicians to promote the conservation provisions of the Federal Farm Bill and other conservation program opportunities to private landowners. The Environmental and Natural Resources Trust Fund (ENRTF) via LCCMR recommendations provided \$1.0M in FY10-11, \$625,000 in FY12-13, \$3.0M in FY 14-15 and \$1.0M in FY 16-17.

Per MS 97A.056, Subd. 24, Any state agency or organization requesting a direct appropriation from the OHF must inform the LSOHC at the time of the request for funding is made, whether the request is supplanting or is a substitution for any previous funding that was not from a legacy fund and was used for the same purpose:

This funding request is not supplanting existing funding or a substitution for any previous funding.

Describe the source and amount of non-OHF money spent for this work in the past:

Not Listed

# **Activity Details**

#### Requirements:

If funded, this proposal will meet all applicable criteria set forth in MS 97A.056 - Yes

Is the land you plan to acquire (easement) free of any other permanent protection - Yes

Do you anticipate federal funds as a match for this program - No

#### Land Use:

Will there be planting of corn or any crop on OHF land purchased or restored in this program - Yes

#### Explain

In certain circumstances food plots for wildlife are an allowable use on RIM easements and must be part of an approved Conservation Plan. Under this proposal no food plots would be allowed on remnant prairies which have never been cultivated (only areas that buffer remnant prairies). Food plots on narrow buffers, steep slopes and wet areas are not allowed but may be offered on any potential surrounding grass buffer on prior cultivated lands. RIM policy limits food plots to 10% of the total easement area or 5 acres whichever is smaller. There is no cost share for establishment of food plots and upon termination and/or abandonment the landowners must reestablish the vegetation as prescribed in the Conservation Plan at their own expense. Food plots are a rarely selected option by landowners, to date only 2.2% of RIM easements have food plots.

Are any of the crop types planted GMO treated - No

Will the eased land be open for public use - No

Are there currently trails or roads on any of the acquisitions on the parcel list - Yes

Describe the types of trails or roads and the allowable uses:

Though uncommon, there could be a potential for new minimal use trails, if they contribute to easement maintenance or benefit the easement site (e.g. firebreaks, berm maintenance, etc). Unauthorized trails identified during the monitoring process are in violation of the easement.

Will the trails or roads remain and uses continue to be allowed after OHF acquisition - Yes

How will maintenance and monitoring be accomplished:

The easements secured under this project will be managed as part of the MN Board of Water and Soil Resources (BWSR) RIM Reserve Program that has over 6,500 easements currently in place. Easements are monitored annually for each of the first 5 years and then every 3rd year after that. BWSR, in cooperation with Soil and Water Conservation Districts (SWCD), implement a stewardship process to track, monitor quality and assure compliance with easement terms. Under the terms of the Reinvest In Minnesota (RIM) Easement Program, landowners are required to maintain compliance with the easement. A conservation plan is developed with the landowner and maintained as part of each easement. Basic easement compliance costs are borne by the landowner, periodic enhancements may be cost shared from a variety of sources.

Will new trails or roads be developed or improved as a result of the OHF acquisition - Yes

Describe the types of trails or roads and the allowable uses:

Though uncommon, there could be a potential for new minimal use trails, if they contribute to easement maintenance or benefit the easement site (e.g. firebreaks, berm maintenance, etc). Unauthorized trails identified during the monitoring process are in violation of the easement.

How will maintenance and monitoring be accomplished:

The easements secured under this project will be managed as part of the MN Board of Water and Soil Resources (BWSR) RIM Reserve Program that has over 6,500 easements currently in place. Easements are monitored annually for each of the first 5 years and then every 3rd year after that. BWSR, in cooperation with Soil and Water Conservation Districts (SWCD), implement a stewardship process to track, monitor quality and assure compliance with easement terms. Under the terms of the Reinvest In Minnesota (RIM) Easement Program, landowners are required to maintain compliance with the easement. A conservation plan is developed with the landowner and maintained as part of each easement. Basic easement compliance costs are borne by the landowner, periodic enhancements may be cost shared from a variety of sources.

# **Accomplishment Timeline**

Activity	Approximate Date Completed
Enrollment of 1000 acres of Reinvest in Minnesota (RIM) private land easements	June 30, 2024
Final Report Submitted	November 1, 2024

# **Budget Spreadsheet**

### Total Amount of Request: \$4,370,000

### **Budget and Cash Leverage**

BudgetName	LSOHC Request	Anticipated Leverage	Leverage Source	Total
Personnel	\$192,500	\$0		\$192,500
Contracts	\$27,300	\$0		\$27,300
Fee Acquisition w/ PILT	\$0	\$0		\$0
Fee Acquisition w/o PILT	\$0	\$0		\$0
Easement Acquisition	\$4,024,500	\$0		\$4,024,500
Easement Stewardship	\$84,500	\$0		\$84,500
Travel	\$7,600	\$0		\$7,600
Pro fessio na l Services	\$0	\$0		\$0
Direct Support Services	\$19,400	\$0		\$19,400
DNR Land Acquisition Costs	\$0	\$0		\$0
Capital Equipment	\$0	\$0		\$0
Other Equipment/Tools	\$10,900	\$0		\$10,900
Supplies/Materials	\$3,300	\$0		\$3,300
DNR IDP	\$0	\$0		\$0
Total	\$4,370,000	\$0	-	\$4,370,000

#### Personnel

Position	FTE	Over#ofyears	LSOHC Request	Anticipated Leverage	Leverage Source	Total
Program Management	0.25	5.00	\$137,600	\$0		\$137,600
Easement Processing	0.25	3.00	\$35,000	\$0		\$35,000
Engineering/Eco Services	0.07	3.00	\$19,900	\$0		\$19,900
Total	0.57	11.00	\$192,500	\$0	-	\$192,500

Amount of Request: \$4,370,000

Amount of Leverage: \$0

Leverage as a percent of the Request: 0.00%

DSS + Personnel: \$211,900

As a % of the total request: 4.85%

Easement Stewardship: \$84,500

As a % of the Easement Acquisition: 2.10%

#### How did you determine which portions of the Direct Support Services of your shared support services is direct to this program:

BWSR calculates direct support services costs that are directly related to and necessary for each request based on the type of work being done.

#### Does the amount in the contract line include R/E work?

No. Estimated restoration costs are included in the easements acquisition line. We estimate that LSOHC costs for restoration will amount to \$400,000.

Does the amount in the travel line include equipment/vehicle rental? - No

#### Explain the amount in the travel line outside of traditional travel costs of mileage, food, and lodging:

The travel line will only be used for traditional travel costs.

#### Describe and explain leverage source and confirmation of funds:

No leverage source listed.

## Does this proposal have the ability to be scalable? - Yes

Tell us how this project would be scaled and how administrative costs are affected, describe the "economy of scale" and how outputs would change with reduced funding, if applicable:

A reduction in funding would reduce outputs proportionally for the most part. Program management costs would be the exception, due to program development and oversight remaining somewhat consistent regardless of appropriation amount.

# **Output Tables**

# Table 1a. Acres by Resource Type

Туре	Wetlands	Prairies	Forest	Habitats	Total
Restore	0	0	0	0	0
Pro tect in Fee with State PILT Liability	0	0	0	0	0
Protect in Fee W/O State PILT Liability	0	0	0	0	0
Protect in Easement	0	1,000	0	0	1,000
Enhance	0	0	0	0	0
Total	0	1,000	0	0	1,000

## Table 1b. How many of these Prairie acres are Native Prairie?

Туре	Native Prairie
Restore	0
Pro tect in Fee with State PILT Liability	0
Protect in Fee W/O State PILT Liability	0
Pro tect in Easement	40
Enhance	0
Total	40

# Table 2. Total Requested Funding by Resource Type

Туре	Wetlands	Prairies	Forest	Habitats	Total
Restore	\$0	\$0	\$0	\$0	\$0
Pro tect in Fee with State PILT Liability	\$0	\$0	\$0	\$0	\$0
Protect in Fee W/O State PILT Liability	\$0	\$0	\$0	\$0	\$0
Pro tect in Easement	\$0	\$4,370,000	\$0	\$0	\$4,370,000
Enhance	\$0	\$0	\$0	\$0	\$0
Total	\$0	\$4,370,000	\$0	\$0	\$4,370,000

# Table 3. Acres within each Ecological Section

Туре	Metro/Urban	Forest/Prairie	SEForest	Prairie	Northern Forest	Total
Restore	0	0	0	0	0	0
Protect in Fee with State PILT Liability	0	0	0	0	0	0
Protect in Fee W/O State PILT Liability	0	0	0	0	0	0
Protect in Easement	0	200	0	800	0	1,000
Enhance	0	0	0	0	0	0
Total	0	200	0	800	0	1,000

# Table 4. Total Requested Funding within each Ecological Section

Туре	Metro/Urban	Forest/Prairie	SEForest	Prairie	Northern Forest	Total
Restore	\$0	\$0	\$0	\$0	\$0	\$0
Protect in Fee with State PILT Liability	\$0	\$0	\$0	\$0	\$0	\$0
Protect in Fee W/O State PILT Liability	\$0	\$0	\$0	\$0	\$0	\$0
Protect in Easement	\$0	\$874,000	\$0	\$3,496,000	\$0	\$4,370,000
Enhance	\$0	\$0	\$0	\$0	\$0	\$0
Total	\$0	\$874,000	\$0	\$3,496,000	\$0	\$4,370,000

### Table 5. Average Cost per Acre by Resource Type

Туре	Wetlands	Prairies	Forest	Habitats
Restore	\$0	\$0	\$0	\$0
Protect in Fee with State PILT Liability	\$0	\$0	\$0	\$0
Protect in Fee W/O State PILT Liability	\$0	\$0	\$0	\$0
Pro tect in Easement	\$0	\$4,370	\$0	\$0
Enhance	\$0	\$0	\$0	\$0

## Table 6. Average Cost per Acre by Ecological Section

Туре	Metro/Urban	Forest/Prairie	SEForest	Prairie	Northern Forest
Restore	\$0	\$0	\$0	\$0	\$0
Protect in Fee with State PILT Liability	\$0	\$0	\$0	\$0	\$0
Protect in Fee W/O State PILT Liability	\$0	\$0	\$0	\$0	\$0
Protect in Easement	\$0	\$4,370	\$0	\$4,370	\$0
Enhance	\$0	\$0	\$0	\$0	\$0

### Target Lake/Stream/River Feet or Miles

0

I have read and understand Section 15 of the Constitution of the State of Minnesota, Minnesota Statute 97A.056, and the Call for Funding Request. I certify I am authorized to submit this proposal and to the best of my knowledge the information provided is true and accurate.

# **Parcel List**

#### Explain the process used to select, rank and prioritize the parcels:

Through a combination of eligibility screening and a scoring and ranking process, each application will be assessed on its potential to restore functions and values (optimize wildlife habitat benefits) and to provide other landscape benefits. Each site is considered on its benefits to the surrounding landscape, as well as the site-specific features which highlight the benefits of selection for permanent protection. During the application process, a review of adjacent permanent habitat and easement size is conducted to indicate a site's usefulness as a corridor or extension to an existing habitat complex.

## Section 1 - Restore / Enhance Parcel List

No parcels with an activity type restore or enhance.

#### Section 2 - Protect Parcel List

No parcels with an activity type protect.

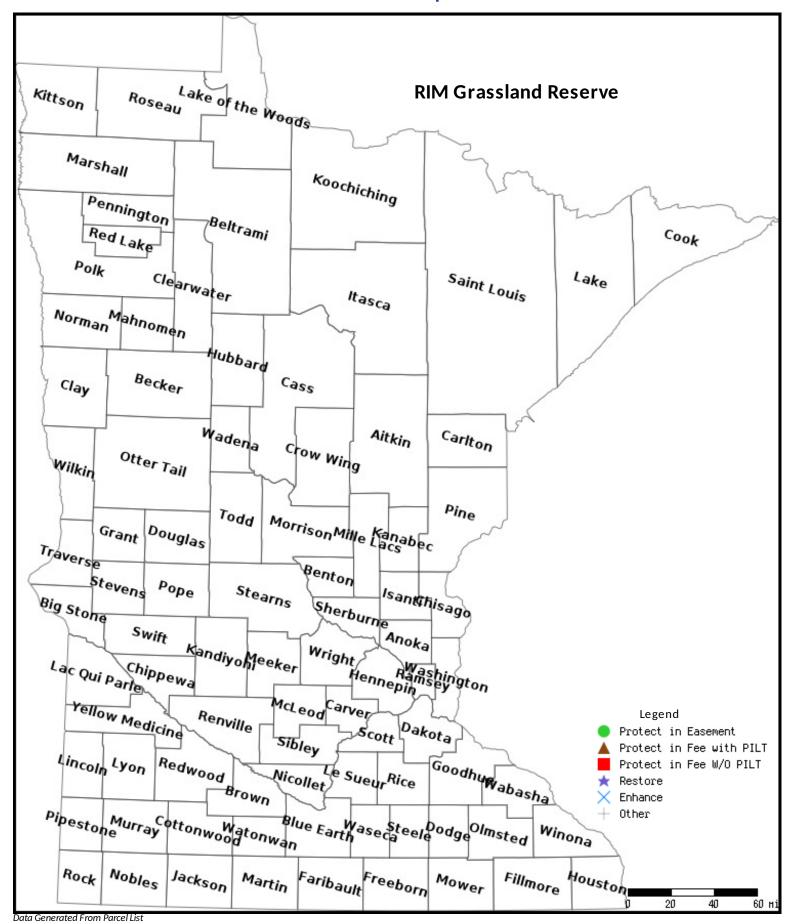
# **Section 2a - Protect Parcel with Bldgs**

No parcels with an activity type protect and has buildings.

## **Section 3 - Other Parcel Activity**

No parcels with an other activity type.

# **Parcel Map**



Page **11** of **11** 





**RIM Grassland Reserve** 

# **RIM Grassland Reserve**

# **Grasslands at Risk**

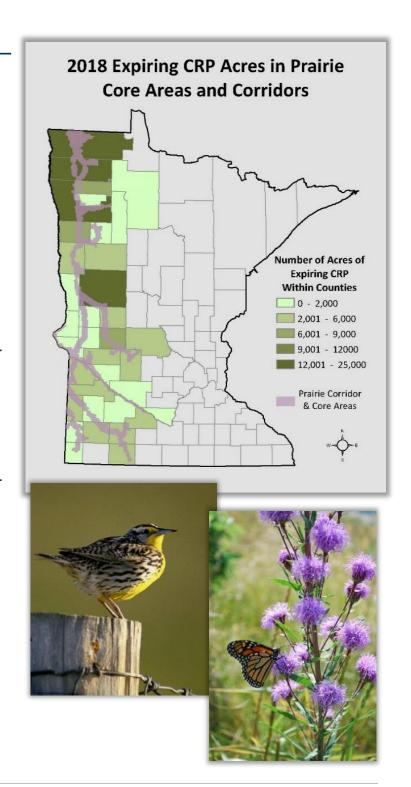
- In 2018 alone over 200,000 acres of CRP will expire in Minnesota, including remnant native habitats.
- Over the next three years 347,000 additional acres will expire (totaling around 542 square miles).
- Loss of native prairie has significant implications for over 150 Species of Greatest Conservation Need that rely on grasslands such as prairie chicken, meadowlarks, northern pintail and many butterfly species.

# **Project Request**

\$4.37 million for conservation easements to provide permanent protection for 1,000 acres of high priority grassland acres.

# **Project Benefits**

- This program is structured to maximize landscape and other benefits including:
  - Benefiting a wide range of grassland wildlife including endangered birds and butterflies.
  - Helping to protect the genetic diversity of grassland plants and animals.
  - Using the expertise of Minnesota Prairie Plan Local Technical Teams.
  - Creating and sustaining Minnesota jobs.

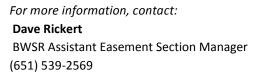


# **How this Program Will Work**

- Reinvest in Minnesota (RIM) is Minnesota's primary private lands easement program, focused on restoring wetland and upland habitats.
- Protecting and restoring native prairie as part of habitat complexes (focus on Minnesota Prairie Conservation Plan identified landscapes).
- Focusing on lands with cropping history (expiring CRP) and moderate quality native prairie that can be enhanced through restoration activities.
- Ranking and project guidance by Local Prairie Plan technical teams.
- Achieving restoration through prescribed burning, woody vegetation removal, conservation grazing, and planting of local ecotype seed in areas buffering native prairie.









John Voz RIM Easement and Working Lands Specialist (218) 846-8426

andowner/Project Name:	County (Field Office):	Prepared By:	ed By: Date:	
Offer must meet the min o be eligible.	imum criteria outlined in	the SWCD/LTT	guidance de	ocumen
actors		Poss	ible Points	Score
Prairie Plan Prairie Core Prairie Corrido Prairie Ag Ma			25 pts 20 pts 0 pts	0
2 Risk of Con High-(< 5yrs. Medium(>5yrs. Low-(Isolated	CRP) s. CRP)		20 pts 10 pts 0 pts	0
complex >	djacent to a protected habitat with		15 pts 10 pts 5 pts 0 pts	0
Wetland prese Riparian to lak	eteristics-check all that ap nt or restoration potential te or stream within 1/2 mi.	ply	5 pts 5 pts 5 pts	0
5 - 20 Native spe	ecies exist or planted	by invasive	10 pts 5 pts 0 pts (10) pts	0
	Easement Size ifficance or > 80 ac.		15 pts 10 pts 5 pts 0 pts	0
TOTAL				0